CITY OF SANTA FE AGUA FRIA / SOUTH MEADOWS INTERSECTION IMPROVEMENTS CIP 853-C



Public Meeting

City of Santa Fe

Santa Fe Engineering Consultants, LLC

February 26, 2019

Introduction



City of Santa Fe – Public Works John Romero, P. E., Engineer Division Director Sarah Anderson, P.E., Section Supervisor Michelle Martinez, Project Administrator



Santa Fe Engineering Consultants, LLC. Michael Gomez, P.E., Traffic Engineer Eric Cornelius, P.E., Design Engineer Bernadette Scargall, Project Manager



Ecosphere Jerusha Rawlings, PhD, Biologist

Purpose of Public Meeting



Review the project and why it is happening



Coordination with other projects



Obtain input

Project Goals



Address Traffic Issues at Agua Fria / South Meadows Intersection



Improve safety per Santa Fe Metropolitan Plans as a short term priority



Improve pedestrian access per Americans with Disabilities Act (ADA)

Project Funding

Funding for the preferred alternative will be from:

- 2015 and 2018 Capital Outlay Funds NM State Legislature - \$125,000
- Municipal Arterial Program Funds New Mexico Department of Transportation - \$440,750
- Developer Impact Fees City of Santa Fe Remaining funds

Project Area and Location



Project Limits



What We Have Done So Far



Obtained topographic mapping



Documented Existing Conditions



Conducted Traffic Counts




Prepared Alternatives For Consideration

Existing Traffic Volumes



REFERENCE: GOOGLE EARTH PRO IMAGE DATE 6-10-2017



PEAK HOURS FOR TRAFFIC COUNT DATED November 15, 2018

AM	PM
7:15 AM to 8:15 AM	4:30 to 5:30 PM

11, 25

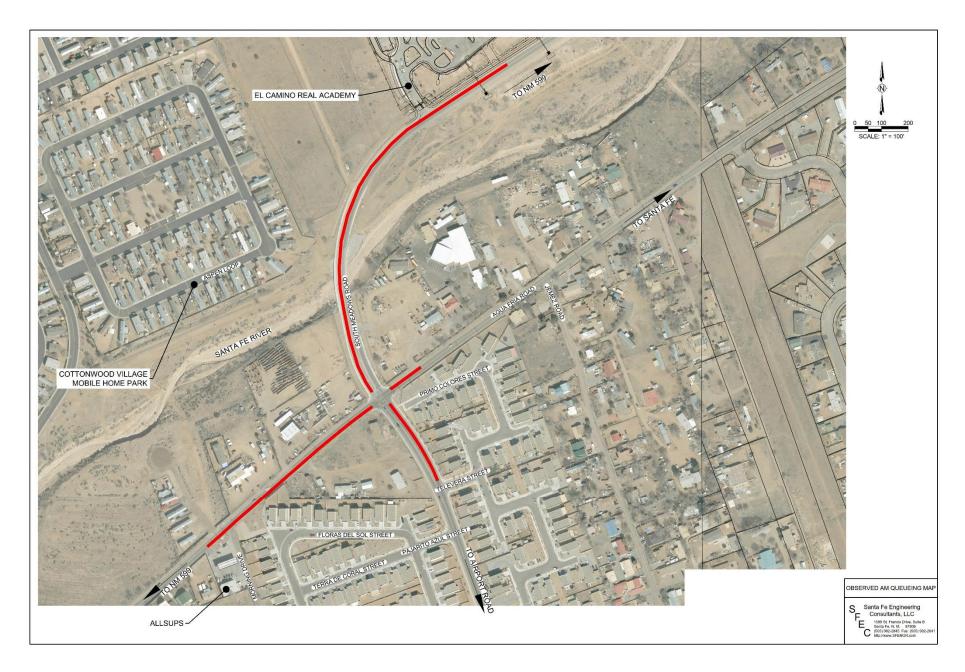
LEGEND

50

DENOTES PEAK HOUR TRAFFIC VOLUME AM, PM

DENOTES MOVEMENT

EXISTING TRAFFIC VOLUMES AGUA FRIA ROAD & SOUTH MEADOWS ROAD





Crash Data

CRASHES NEAR THE INTERSECTION OF AGUA FRIA ROAD AND SOUTH MEADOWS ROAD, 2011 - 2016

FIGURE 1: CRASHES NEAR THE INTERSECTION OF AGUA FRIA ROAD AND SOUTH MEADOWSROAD, 2011 - 2016

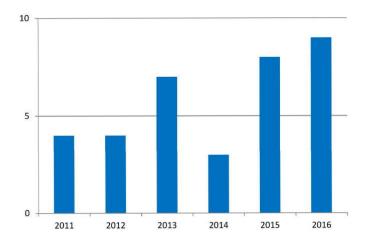


TABLE 1: CRASHES NEAR THE INTERSECTION OF AGUA FRIA ROAD AND SOUTH MEADOWS ROAD BY CRASH SEVERITY, 2011 - 2016

					PROPERT	Y DAMAGE			
	FATAL CRASHES		INJURY	CRASHES	ONLY	CRASHES	TOTAL CRASHES		
YEAR	COUNT	PERCENT	COUNT	PERCENT	COUNT	PERCENT	COUNT	PERCENT	
2011	0	0.0%	3	21.4%	1	4.8%	4	11.4%	
2012	0	0.0%	2	14.3%	2	9.5%	4	11.4%	
2013	0	0.0%	2	14.3%	5	23.8%	7	20.0%	
2014	0	0.0%	1	7.1%	2	9.5%	3	8.6%	
2015	0	0.0%	2	14.3%	6	28.6%	8	22.9%	
2016	0	0.0%	4	28.6%	5	23.8%	9	25.7%	
GRAND TOTAL	0	0.0%	14	100.0%	21	100.0%	35	100.0%	

Crash Data

TABLE 2: PEOPLE IN CRASHES NEAR THE INTERSECTION OF AGUA FRIA ROAD AND SOUTH MEADOWS ROAD BY SEVERITY OF INJURY, 2011 - 2016

	FATA	LITIES	SERIOUS INJURIES		SUSPECTED MINOR INJURIES		POSSIBLE INJURIES		NO APPARENT INJURIES		TOTAL PEOPLE IN CRASHES	
YEAR	COUNT	PERCENT	COUNT	PERCENT	COUNT	PERCENT	COUNT	PERCENT	COUNT	PERCENT	COUNT	PERCENT
2011	0	0.0%	0	0.0%	0	0.0%	3	25.0%	9	11.1%	12	12.6%
2012	0	0.0%	0	0.0%	0	0.0%	4	33.3%	16	19.8%	20	21.1%
2013	0	0.0%	0	0.0%	1	100.0%	2	16.7%	20	24.7%	23	24.2%
2014	0	0.0%	0	0.0%	0	0.0%	1	8.3%	6	7.4%	7	7.4%
2015	0	0.0%	0	0.0%	0	0.0%	2	16.7%	24	29.6%	26	27.4%
2016	0	0.0%	0	0.0%	1	0.0%	4	33.3%	22	27.2%	27	28.4%

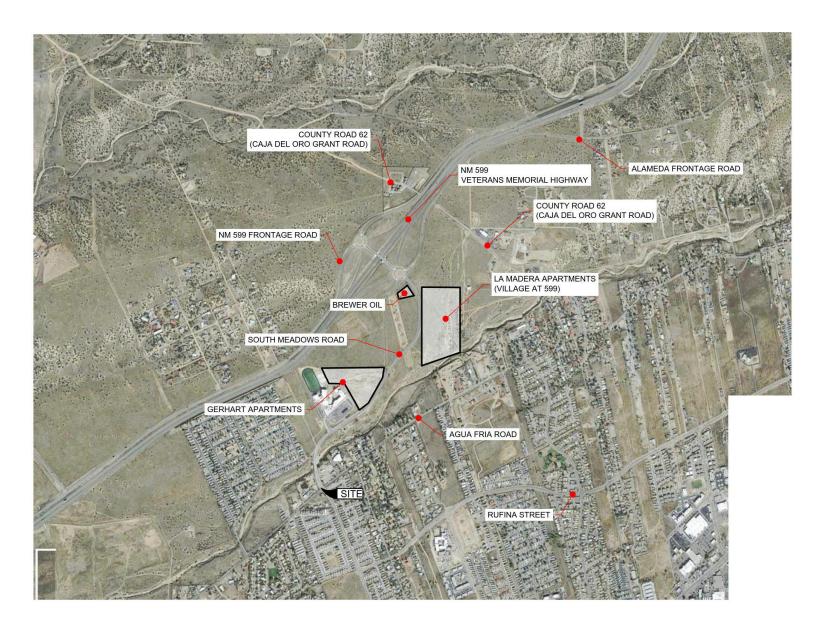
TABLE 3: CRASHES NEAR THE INTERSECTION OF AGUA FRIA ROAD AND SOUTH MEADOWS ROAD BY CRASH CLASSIFICATION, 2011 - 2016

CRASH CLASSIFICATION	2011	2012	2013	2014	2015	2016	6-YEAR TOTAL
OTHER VEHICLE	3	3	6	2	6	9	29
OTHER	1	1	1	1	2	0	6
GRAND TOTAL	4	4	7	3	8	9	35

TABLE 4: CRASHES NEAR THE INTERSECTION OF AGUA FRIA ROAD AND SOUTH MEADOWS ROAD BY TOP CONTRIBUTING FACTOR, 2011 - 2016

HIGHEST CONTRIBUTING FACTOR TO CRASH	2011	2012	2013	2014	2015	2016	6-YEAR
FOLLOWING TO CLOSELY	1	2	3	1	5	2	
FAILED TO YIELD RIGHT OF WAY	1	1	2	0	1	1	6
OTHER	1	1	0	2	1	0	5
DRIVER INATTENTION	0	0	0	0	0	4	4
ALCOHOL/DRUG INVOLVED	1	0	1	0	0	1	3
MADE IMPROPER TURN	0	0	1	0	0	1	2
EXCESSIVE SPEED	0	0	0	0	1	0	1
GRAND TOTAL	4	4	7	3	8	9	35

Future Developments



Existing Conditions & Constraints



Traffic congestion



Long traffic backups impacting access and mobility



Safety deficiencies



Accident data

Right-of-Way



Environmental & Cultural investigations

Guiding Principles for Alternatives

Improve capacity to traffic operations.

- Provide pedestrian and bicycle facilities to improve safety.
- •Minimize tree removal.
- Minimize right of way acquisition.
- Minimize disruption to existing driveways.
- Minimize environmental impacts.
- •Minimize utility relocations.
- Constructability.



Alternatives Considered

1. No build Alternative

2. Build a Roundabout

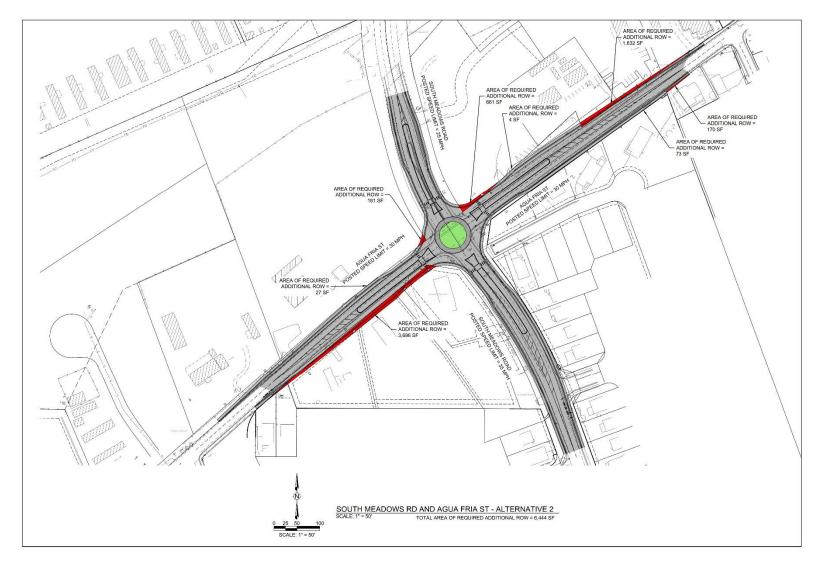
3. Improve existing Signalized Intersection

Alternative 1

No Build

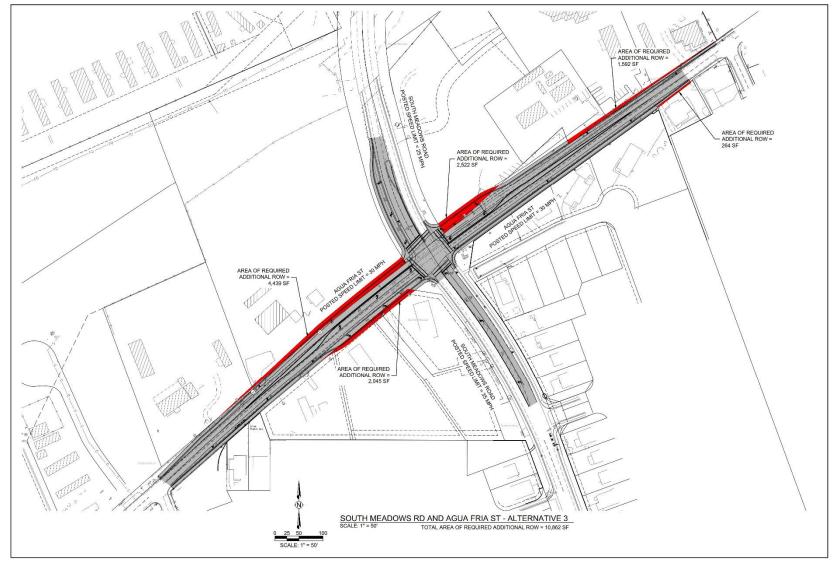
- Continued traffic congestion
- Continued long delays
- Increased crashes

Alternative 2



18

Alternative 3 – Preferred Alt



Environmental Concerns

- No Impacts to Cultural Resources
 - Area is in an archaeological review district and has been cleared
- No Impacts to Biological Resources
- No hazardous Materials

Environmental Concerns

- Underground storage tanks, hazardous materials, and the Santa Fe River
 - Ecosphere reviewed environmental databases, aerial photography, and data provided by the New Mexico Environment Department (NMED) and other regulatory agencies.
 - Historical and existing facilities were reviewed for violations and releases one release in 1994 was remediated and cleared by NMED in 2002.
 - It is highly unlikely that soil or groundwater in the project area is contaminated by hazardous materials.
 - Best management practices should be implemented during construction to protect the Santa Fe River from sediment releases into the channel.

Environmental Concerns

Cutting trees during bird mating season

To avoid violation of the federal Migratory Bird Treaty Act, clearance of vegetation should take place outside the general migratory bird nesting season (April through August). If vegetation will be cleared within the nesting season, nest surveys should be conducted, and active nests avoided until the nestlings have fledged.

 Proposed construction would disturb less than the 2-acre threshold required for archaeological review. There are no known archaeological sites in the project area.



Review	Review comments / feedback
Select	Select an alternative
Finalize	Finalize Traffic Impact Analysis
Finalize	Finalize Environmental Study
Finalize	Finalize Design

Next Steps

Current Project Schedule



Construction Spring 2020 (preliminary estimate) School is not in session



Construction activities 3-4 month approximate



Depends on funding, right-of-way acquisition, and completion of construction plans



Questions and Answers

Thank You!

Your comments and concerns are appreciated!

For further comments or questions after the meeting contact: City of Santa Fe Public Works (505) 955-6931 Email comments to: mrmartinez1@santafenm.gov