1	CITY OF SANTA FE, NEW MEXICO
2	ORDINANCE NO. 2021-7
3	
4	
5	AN ORDINANCE
6	AMENDING THE OFFICIAL ZONING MAP OF THE CITY OF SANTA FE TO AMEND
7	THE BOUNDARIES OF THE SCHC SOUTH CENTRAL HIGHWAY CORRIDOR
8	PROTECTION DISTRICT TO EXCLUDE TWO (2) PARCELS OF LAND COMPRISING
9	APPROXIMATELY 22.7 ACRES WITHIN SECTION 2, T.16N., R.9E., N.M.P.M., SANTA
10	FE COUNTY, NEW MEXICO, LOCATED AT THE NORTHWEST AND SOUTHWEST
11	CORNERS OF ZIA ROAD AND SAINT FRANCIS DRIVE (CASE NO. 2020-2900, ZIA
12	STATION SCHC OVERLAY REZONING).
13	
14	BE IT ORDAINED BY THE GOVERNING BODY OF THE CITY OF SANTA FE:
15	Section 1. The following real property (the "Property") located within the municipal
16	boundaries of the City of Santa Fe, which has been located within the boundaries of the overlay
17	zoning district known as the SCHC South Central Highway Corridor Protection District, is hereby
18	removed from the overlay zoning district:
19	Tract A, the parcel of land comprising approximately 13.3 acres generally located at the
20	northwest corner of Zia Road and Saint Francis Drive, lying within Section 2, T.16N.,
21	R.9E., N.M.P.M., Santa Fe County, New Mexico, more fully described in the Legal
22	Description in EXHIBIT A, attached hereto and incorporated by reference;

Tract B, the parcel of land comprising approximately 9.4 acres generally located at the

southwest corner of Zia Road and Saint Francis Drive, lying within Section 2, T.16N.,

10293.1

23

24

25

and

1	R.9E., N.M.P.M., Santa Fe County, New Mexico, more fully described in the Legal
2	Description in EXHIBIT B, attached hereto and incorporated by reference.
3	Section 2. The official zoning map of the City of Santa Fe adopted by Ordinance No.
4	2001-27 is hereby amended to conform to the change in zoning classification for the Property
5	described in Section 1 of this Ordinance.
6	PASSED, APPROVED, and ADOPTED this 8th day of April, 2021.
7	
8	m
9	
10	ALAN WEBBER, MAYOR
11	ATTEST:
12	
13	Krita Mihla
14	KRISTINE MIHELCIC, CITY CLERK
15	APPROVED AS TO FORM:
16	S. Mr.
17	
18	ERIN K. MØSHERRY, CITY ATTORNEY
19	
20	
21	
22	
23	
24	Bill No. 2021-8
25	Legislation/2021/Ordinances/2021-7 Zia Station SCHC Rezoning

10293.1 2

Legal Description-North Parcel

A TRACT OF LAND LYING AND SITUATE WITHIN SECTION 2, TOWNSHIP 16 NORTH, RANGE 9 EAST, NEW MEXICO PRINCIPAL MERIDIAN, CITY OF SANTA FE, SANTA FE COUNTY, NEW MEXICO, SAID TRACT BEING MORE PARTICULARLY DESCRIBED BY NEW MEXICO STATE PLANE COORDINATE SYSTEM GRID BEARING (CENTRAL ZONE NAD 1983) AND GROUND DISTANCES (US SURVEY FOOT) AS FOLLOWS:

BEGINNING AT THE NORTHEAST CORNER OF DESCRIBED TRACT, LYING ON THE WEST RIGHT OF WAY LINE OF ST. FRANCIS DRIVE, MARKED BY A FOUND REBAR WITH YELLOW PLASTIC CAP "5217" FROM WHENCE A TIE TO SANTA FE COUNTY CONTROL MONUMENT CP-96-SCFC-100-0 BEARS N 40'41'58" E, A DISTANCE OF 1602.25 FEET;

THENCE FROM SAID POINT OF BEGINNING, ALONG SAID WEST RIGHT OF WAY LINE, S 00'55'30" E, A DISTANCE OF 378.84 FEET TO AN ANGLE POINT;

THENCE LEAVING SAID WEST RIGHT OF WAY LINE, S 71"12"19" W, A DISTANCE OF 101.33 FEET TO A POINT OF NON-TANGENT CURVATURE;

THENCE ALONG A NON-TANGENT CURVE TO THE RIGHT, HAVING AN ARC LENGTH OF 151.13 FEET, A RADIUS OF 731.84 FEET, A DELTA ANGLE OF 11'49'54", A CHORD BEARING OF S 12'52'44" E, AND A CHORD LENGTH OF 150.86 FEET A POINT OF COMPOUND CURVATURE

THENCE ALONG A COMPOUND CURVE TO THE RIGHT, HAVING AN ARC LENGTH OF 95.22 FEET, A RADIUS OF 992.57 FEET, A DELTA ANGLE OF 05'29'47", A CHORD BEARING OF S 04'12'54" E, AND A CHORD LENGTH OF 95.18 FEET AN ANGLE POINT;

THENCE S 01"28'01" E, A DISTANCE OF 53.74 FEET TO AN ANGLE POINT;

THENCE S 11'26'12" W, A DISTANCE OF 172.17 FEET TO THE SOUTHEAST CORNER OF DESCRIBED TRACT, LYING ON THE NORTH RIGHT OF WAY LINE OF ZIA ROAD;

THENCE ALONG SAID NORTH RIGHT OF WAY LINE, S 88'47'41" W, A DISTANCE OF 613.80 FEET THE SOUTHWEST CORNER OF DESCRIBED TACT;

THENCE LEAVING SAID NORTH RIGHT OF WAY LINE, N 11.47'02" E, A DISTANCE OF 225.62 FEET TO AN ANGLE POINT:

THENCE N 05°26'32" E, A DISTANCE OF 119.27 FEET TO AN ANGLE POINT;

THENCE N 09'41'56" W, A DISTANCE OF 65.43 FEET TO AN ANGLE POINT;

THENCE N 15'45'03" W, A DISTANCE OF 156.95 FEET TO AN ANGLE POINT;

THENCE N 06'35'05" W, A DISTANCE OF 352.64 FEET TO THE NORTHWEST CORNER OF DESCRIBED TRACT;

THENCE S 88'28'24" E. A DISTANCE OF 99.00 FEET TO A POINT OF NON-TANGENT CURVATURE:

THENCE ALONG A NON-TANGENT CURVE TO THE RIGHT, HAVING AN ARC LENGTH OF 20.29 FEET, A RADIUS OF 731.84 FEET, A DELTA ANGLE OF 0135'18", A CHORD BEARING OF S 6545'49" E, AND A CHORD LENGTH OF 20.29 FEET AN ANGLE POINT;

THENCE N 19'52'33" E, A DISTANCE OF 85.88 FEET TO A POINT OF NON-TANGENT CURVATURE;

THENCE ALONG A NON-TANGENT CURVE TO THE RIGHT, HAVING AN ARC LENGTH OF 204.91 FEET, A RADIUS OF 701.78 FEET, A DELTA ANGLE OF 16 43'47", A CHORD BEARING OF S 59'24'58" E, AND A CHORD LENGTH OF 204.19 FEET AN ANGLE POINT;

THENCE N 80°51'21" E, A DISTANCE OF 146.64 FEET TO AN ANGLE POINT;

THENCE S 88'43'56" E, A DISTANCE OF 265.14 FEET TO THE POINT OF BEGINNING, CONTAINING 13.3396 ACRES (581,072 SQUARE FEET), MORE OR LESS

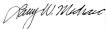
LESS AND EXCEPTING THEREFROM ANY PORTION OF THE PREMISES HEREIN DESCRIBED WHICH IS OWNED IN FEE SIMPLE BY THE STATE OF NEW MEXICO

REG

"ISTERED"

Surveyor's Certificate

I, LARRY W. MEDRANO, A REGISTERED PROFESSIONAL SURVEYOR UNDER THE LAWS OF THE STATE OF NEW MEXICO, HEREBY CERTIFY THAT THIS EXHIBIT (UN-CLASSIFIE SURVEYING, WAS PREPARED FROM FIELD NOTES OF AN ACTUAL SURVEY MEETING THE MINIMUM REQUIREMENTS FOR THIS CLASSIFICATION OF SURVEY AS PER THE MINIMUM STANDARDS FOR LAND SURVEYING IN NEW MEXICO AS ADOPTED BY THE N.M. BOARD OF LICENSURE FOR ENGINEERS AND SURVEYORS, AND IS TRUE AND CORRECT TO THE BEST OF MY KNOWLEDGE AND BELIEF.



Digitally signed by Larry W Medrano Reason: I agree to the terms defined by the placement of my signature on this document Date: 2021.0308 12:00:00-07'00'

LARRY W. MEDRANO N.M.P.S. No. 11993


\PRECIBION

SURVEYS, INC.

OFFICE LOCATION: 9200 San Mateo Boulevard, NE AlDuquerque, NM 87113

DATE

COORDINATE AND DIMENSION INFORMATION				PLSS INFORMATION					
		IC NETWORK	LAND GRANT n/a						
			ROTATION ANGLE:						
CONTROL USED:			0° 00' 00.00" BASE POINT N = 0	SECTION 2	TOWNSHIP 16 NORTH	RANGE 9 EAST	MERIDIAN NMPM	DRAWN BY: JK	CHECKED BY: LM
COMBINED SCALE FACTOR: GRID TO GROUND: GROUND TO GRID:	1.00041747 GROU	ANNOTATION VID NNOTATION:	E=0	CITY SANTA FE		COUNTY SANTA FE	STATE NM	PSI JOB NO. 204138EX	SHEET NUMBER 1 OF 1



Legal Description-South Parcel



TRACT OF LAND LYING AND SITUATE WITHIN SECTION 2, TOWNSHIP 16 NORTH, RANGE 9 EAST, NEW MEXICO PRINCIPAL MERIDIAN, CITY OF SANTA FE, SANTA FE COUNTY, NEW MEXICO, SAID TRACT BEING MORE PARTICULARLY DESCRIBED BY NEW MEXICO STATE PLANE COORDINATE SYSTEM GRID BEARING (CENTRAL ZONE NAD 1983) AND GROUND DISTANCES (US SURVEY FOOT) AS FOLLOWS:

BEGINNING AT THE NORTHEAST CORNER OF DESCRIBED TRACT, FROM WHENCE A TIE TO SANTA FE COUNTY CONTROL MONUMENT CP-96-SCFC-100-0 BEARS N $26^{\circ}04'31''$ E, A DISTANCE OF 2488.14 FEET;

THENCE FROM SAID POINT OF BEGINNING, S 06"08"30" E, A DISTANCE OF 60.41 FEET TO AN ANGLE POINT;

THENCE S 00'54'41" E, A DISTANCE OF 686.03 FEET TO AN ANGLE POINT;

THENCE S 27'25'46" W, A DISTANCE OF 243.47 FEET TO A POINT OF NON-TANGENT CURVATURE;

THENCE ALONG A NON-TANGENT CURVE TO THE RIGHT, HAVING AN ARC LENGTH OF 48.86 FEET, A RADIUS OF 584.17 FEET, A DELTA ANGLE OF 04'47'33", A CHORD BEARING OF S 01'27'46" W, AND A CHORD LENGTH OF 48.85 FEET THE SOUTHEAST CORNER OF DESCRIBED TRACT;

THENCE S 79'10'46" W, A DISTANCE OF 88.47 FEET TO THE SOUTHWEST CORNER OF DESCRIBED TRACT, LYING ON THE EAST RIGHT OF WAY LINE OF GALISTEO ROAD;

THENCE ALONG SAID EAST RIGHT OF WAY LINE THE FOLLOWING THREE COURSES, ALONG A NON-TANGENT CURVE TO THE LEFT, HAVING AN ARC LENGTH OF 229.15 FEET, A RADIUS OF 499.17 FEET, A DELTA ANGLE OF 26'18'09", A CHORD BEARING OF N 06'44'11" W, AND A CHORD LENGTH OF 227.15 FEET A POINT OF TANGENCY;

THENCE N 16'07'07" W, A DISTANCE OF 238.92 FEET TO A POINT OF TANGENCY;

THENCE ALONG A CURVE TO THE RIGHT, HAVING AN ARC LENGTH OF 282.59 FEET, A RADIUS OF 849.60 FEET, A DELTA ANGLE OF 19'03'28", A CHORD BEARING OF N 07'59'53" W, AND A CHORD LENGTH OF 281.29 FEET TO AN ANGLE POINT;

THENCE LEAVING SAID EAST RIGHT OF WAY LINE, N 88'45'07" W, A DISTANCE OF 396.02 FEET TO AN ANGLE POINT;

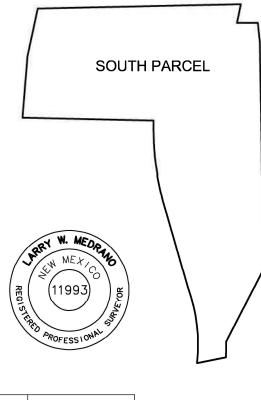
THENCE N 04'40'32" E, A DISTANCE OF 184.51 FEET TO AN ANGLE POINT;

THENCE N 12'04'18" E, A DISTANCE OF 147.56 FEET TO THE NORTHWEST CORNER OF DESCRIBED EASEMENT, LYING ON THE SOUTH RIGHT OF WAY LINE OF ZIA ROAD;

THENCE ALONG SAID SOUTH RIGHT OF WAY LINE, N 88'46'36" E, A DISTANCE OF 613.94 FEET TO AN ANGLE POINT:

THENCE LEAVING SAID SOUTH RIGHT OF WAY LINE, S 11'58'11" W, A DISTANCE OF 57.59 FEET TO AN ANGLE POINT;

THENCE N 89'44'01" E, A DISTANCE OF 63.22 FEET TO THE POINT OF BEGINNING, CONTAINING 9.3896 ACRES (409,010 SQUARE FEET), MORE OR LESS



Surveyor's Certificate

I. LARRY W. MEDRANO, A REGISTERED PROFESSIONAL SURVEYOR UNDER THE LAWS I, LARRY W. MEDRANO, A REGISTERED PROFESSIONAL SURVEYOR UNDER THE LAWS
OF THE STATE OF NEW MEXICO, HEREBY CERTIFY THAT THIS EXHIBIT (UM-CLASSIFIED
SURVEYING, WAS PREPARED FROM FIELD NOTES OF AN ACTUAL SURVEY MEETING
THE MINIMUM REQUIREMENTS FOR THIS CLASSIFICATION OF SURVEY AS PER THE
MINIMUM STANDARDS FOR LAND SURVEYING IN NEW MEXICO AS ADOPTED BY THE
N.M. BOARD OF LICENSURE FOR ENGINEERS AND SURVEYORS, AND IS TRUE AND
CORRECT TO THE BEST OF MY KNOWLEDGE AND BELIEF.

Digitally signed by Larry W Medrano Reason: I agree to the terms defined by the placement of my signature on this document bate: 2021 03.0811: 9: 43-0700'

LARRY W MEDRANO N.M.P.S. No. 11993

DATE

\PRECISION SURVEYS, INC. OFFICE LOCATION: 9200 San Mateo Bouleva AlDuquerque, NM 87113

COORDINATE AND DIMENSION INFORMATION				PLSS INFORMATION					
NM-C			IC NETWORK	LAND GRANT n/a					
IGREDITAL DATION INSTITUTE INSTITUTE IGREDITATION				SECTION 2	TOWNSHIP 16 NORTH	RANGE 9 EAST	MER DIAN NMPM	DR AWN BY: JK	CHECKED BY:
COMBINED SCALE FACTOR: GRID TO GROUND: 1.00041747 GROUND TO GRID: 0,99958270 GROUND TO GRID: 0,99958270		E = 0	CITY SANTA F	E .	COUNTY SANTA FE	STATE	PSI JOB NO. 204138EX	SHEET NUMBER 1 OF 1	